Archaeological Evaluation of Land at The Cedars, 21 Bond Gardens, Wallington SM6 7LW



NGR: 529325 164939

Site Code: BOND/EV/17

(Planning Application: D2016/74658/FUL)

SWAT Archaeology

The Office, School Farm Oast

Graveney Road Faversham, Kent, ME13 8UP

Email: info@swatarchaeology.co.uk

Tel.: 01795 532548 and 07885 700112

© SWAT Archaeology 2017 all rights reserved

Contents

List of Figures
List of Plates
1. Summary4
2. Introduction
3. Site Description and Topography4
4. Planning Background5
5. Archaeological and Historical Background5
6. Aims and Objectives6
7. Methodology6
8. Monitoring6
9. Results6
10. Discussion8
11. Finds8
12. Conclusion8
13. Acknowledgements8
14. References9
15. OASIS Summary Form10

List of Figures:

Figure 1: Site location map

Figure 2: Site plan scale 1:500

Figure 3: Plan of Trenches 1 and 2, scale 1:100

Figure 4: Plan of Trench 3, scale 1:100

Figure 5: Representative sections 1.1, 1.2 and 1.3

List of Plates:

Plate 1: Showing the site, Trench 1 in foreground, Trench 2 in background. Looking North-west.

Plate 2: Showing the site, Trench 1 in foreground, Trench 2 in background. Looking south-east

Plate 3: Showing Evaluation Trench 1. Looking west, one and half-metre scales

Plate 4: Showing Evaluation Trench 1. Looking east, one and half-metre scales.

Plate 5: Showing representative section 1.1 in Trench 1 (geo trial test-pit in Trench 1). Looking north, one and half-metre scales.

Plate 6: Showing representative section 2.1 in Trench 2 (geo trial test-pit in Trench 2). Looking east, one and half-metre scales.

Plate 7: Showing evaluation Trench 2. Looking north, one and half-metre scales.

Plate 8: Showing evaluation Trench 3. Looking east, one and half-metre scales.

Plate 9: Showing eastern end of evaluation Trench 3. Looking west, one and half-metre scales.

Plate 10: Showing representative section 3.1 in Trench 3. Looking north, one and half-metre scales.

Plate 11: Showing Trench 4, looking west, half-metre scale

Plate 12: Showing Trench 4, looking north, half-metre scale

Plate 13: Showing foundation trenches, looking NW

Plate 14: Showing foundation trenches, looking SE

<u>Archaeological Evaluation of Land at The Cedars, 21 Bond</u> Gardens, Wallington SM6 7LW

NGR: 529325 164939

Site Code: BOND-EV-17

1. Summary

Swale & Thames Survey Company (SWAT) carried out an archaeological evaluation of land at The

Cedars, 21 Bond Gardens, Wallington in November 2016 and February 2017. A Planning Application

(D2016/74658/FUL) to develop this site for the demolition of the existing building and erection of a

part 3 storey building to the London Borough of Sutton, whereby the Council requested that an Archaeological Evaluation be undertaken in order to determine the possible impact of the

development on any archaeological remains. The work was carried out in accordance with the

requirements set out within an Archaeological Specification (SWAT Specification) and in discussion

with Mark Stevenson Archaeology Advisor (South London). The results of the excavation of four evaluation trenches revealed that no archaeological features were present within the trenches (Figure

4). The natural geology of Clay and Silt was reached at an average depth of between 0.95m and

1.05m below ground level (BGL). The Archaeological Evaluation has been successful in fulfilling the

primary aims and objectives of the Archaeological Specification.

2. Introduction

Swale & Thames Survey Company (SWAT) was commissioned by the land owners to carry out an

archaeological evaluation at the above site. The work was carried out in accordance with the

requirements set out within an Archaeological Specification (SWAT 2016) and in discussion with Mark

Stevenson Archaeology Advisor (South London). The evaluation was carried out in two phases due to

site restrictions and access on 22nd November 2016 with three trenches and on 17th February 2017

with the remaining one trench...

3. Site Description and Topography

The proposed development site is ithin a suburban landscape in south west London between

Wallington and Beddington. Up until 1965 the site was located in the municipal Borough of

Beddington and Wallington, in northeast Surrey. The site is polygonal in shape and set within the

southeast area formed by Bond Gardens street. It is bounded by the late 1950's housing development

which the building are located to the south, the northeast and the west of the project area. The access

is made through Bond Gardens street which form a U shape area located south of Croydon Road and

west of Rectory Lane. The landscape in this area is sloping down toward the river Wandle from a

string of hills running east - west from Guildford to Rochester. The site stands between the southern

4

bank of the river Wandle and the break of slope formed by this hills. The site is generally flat and lays between c.35.5m OD and c.35.2m OD from the south east to the north following the gentle slope of the hills.

The British Geological Survey website shows the site to be located on a bedrock of White Chalk Subgroup, with superficial River Terrace Deposits of Sand and Gravel (undifferentiated).

4. Planning Background

A planning application for the proposed developments have been submitted to the London Borough of Sutton and subsequently granted consents with an attached condition (4) stating that:

No demolition or development shall take place until a stage 1 written scheme of investigation (WSI) has been submitted to and approved by the local planning authority in writing. For land that is included within the WSI, no demolition or development shall take place other than in accordance with the agreed WSI, and the programme and methodology of site evaluation and the nomination of a competent person(s) or organisation to undertake the agreed works. If heritage assets of archaeological interest are identified by stage 1 then for those parts of the site which have archaeological interest a stage 2 WSI shall be submitted to and approved by the local planning authority in writing. For land that is included within the stage 2 WSI, no demolition/development shall take place other than in accordance with the agreed stage 2 WSI which shall include: A. The statement of significance and research objectives, the programme and methodology of site investigation and recording and the nomination of a competent person(s) or organisation to undertake the agreed works B. The programme for post-investigation assessment and subsequent analysis, publication & dissemination and deposition of resulting material. This part of the condition shall not be discharged until these elements have been fulfilled in accordance with the programme set out in the stage 2

5. Archaeological and Historical Background

The development site is in an Area of Archaeological Potential, details of which have been sourced by the Greater London HER team at gher@historicengland.org.uk

The development site lies within the Beddington Archaeological Priority Area which defines the area of the Saxon and Medieval settlement of Beddington. The submitted Archaeological DBA (L-P Archaeology) shows that the site has a moderate to high archaeological potential, particularly for prehistoric artefacts and features and the remains of a mid-19th century rectory.

Further details of previous discoveries and investigations within the immediate and wider area may be found in the both the Greater London HER Team and the Archaeological Desk Based Assessment Report (L-P Archaeology January 2016) of which the current archaeological team had a copy.

6. Aims and Objectives

According the SWAT Archaeological Specification, the aims and objectives for the archaeological work were to ensure that the:

The primary objective of the archaeological evaluation is to establish or otherwise the presence of any potential archaeological features which may be impacted by the proposed development. Also to find out the depths of features below the surface, how much overburden and the extent of the depth of deposits themselves. In addition the dates and quality of any archaeological remains which will be achieved through a limited sample excavation of features. Human remains will not be excavated.

7. Methodology

The Archaeological Specification called for an evaluation by trial trenching comprising a first phase of three trenches within the footprint of the proposed housing development followed on by an additional trench when access was implemented (Figure 2). A 2.5 ton 360° tracked mechanical excavator with a flat-bladed ditching bucket was used to remove the topsoil and subsoil to expose the natural geology and/or the archaeological horizon. All archaeological work was carried out in accordance with the SWAT specification. A single context recording system was used to record the deposits, and context recording numbers were assigned to all deposits for recording purposes. These are used in the report and shown in **bold**. All archaeological work was carried out in accordance with SWAT and ClfA standards and guidance.

8. Monitoring

Curatorial monitoring was available during the course of the evaluation.

9. Results

The evaluation has identified no archaeological features within the trenches (Figure 2).

Trench 1

9.1 The plan is recorded in Figure 4 (see also Plates 1-5). The trench lay on an E to W alignment and measured approximately 14.31m by 1.80m.

Undisturbed natural geology (102) was identified across the trench as mid grey sandy silty clay, at a depth of approximately 0.49m (36.52m aOD) below the present ground surface at 37.01m aOD at west end of trench. The natural geology was sealed by a overburden of demolition material mixed with subsoil (101) 0.25m thick, and above this topsoil mixed with vegetation (100). The trench excavation exposed three modern service trenches (Figure 4). Test pit A was dug at the west end of the trench to a depth of 1.10m.

No archaeology was revealed in the trench or test pit.

Trench 2

9.2 The plan is recorded in Figure 4 (see also Plates 6-7). The trench lay on an NEN to SWS alignment and measured approximately 8.22m by 1.80m.

Undisturbed natural geology **(202)** was identified across the trench as mid grey sandy silty clay, at a depth of approximately 0.38m (36.49m OD) below the present ground surface at 36.87m AOD at the SWS end of the trench. The natural geology was sealed by a overburden of demolition material mixed with subsoil **(201)** 0.25m thick, and above this topsoil mixed with vegetation **(200)**. The trench excavation exposed a modern trench (Figure 4).

No archaeology was revealed in the trench.

Trench 3

9.3 The plan is recorded in Figure 4 (see also Plates 8-10). The trench lay on an SW to EW alignment and measured approximately 22.80m by 1.80m.

Undisturbed natural geology (302) was identified across the trench as mid grey sandy silty clay, at a depth of approximately 0.34m (36.56m OD) below the present ground surface at 36.90m AOD at the trench. The natural geology was sealed by a overburden of demolition material mixed with subsoil (301) 0.25m thick, and above this topsoil mixed with vegetation (300). The trench excavation had to jump several manholes and service pipes (Figure 5).

No archaeology was revealed in the trench.

Trench 4

9.4 The plan is recorded in Figure 6 (see also Plates 11-12). The trench was excavated in the north area of the site designated for community gardens and lay on an N to S alignment and measured approximately 14m by 1.50m.

Undisturbed natural geology **(402)** was identified across the trench as mid grey sandy silty clay, at a depth of approximately 0.84m (36.36m OD) below the present ground surface at 37.20m AOD at mid-trench. The natural geology was sealed by a overburden of modern rubbish mixed with subsoil **(401)** 0.30m thick, and above this topsoil mixed with vegetation **(400)**. A manhole was exposed at the north end of the trench.

No archaeology was revealed in the trench.

Whilst on site for excavation of Trench 4 an opportunity was taken to investigate and record the first phase of foundation trenches (Figure 7 and Plates 13-14). The trenches were 1.6-1.8m deep and four strata's were identified and consisted of:

1. Chalk bedrock (506) at 35.50m aOD

2. Brown red coloured sand (505) 0.10m thick

3. Mid grey sand (504) 0.40 thick

4. Orange sand with some flint inclusions and lenses of pale brown sand 0.70m thick

Topped by demolition material mixed with topsoil

10. Discussion

With some archaeological sites in the vicinity of the development site it was expected that the evaluation may produce evidence of archaeological activity. But there was none. Most of the site has been disturbed by previous development.

11. Finds

No finds were found.

12. Conclusion

The evaluation trench at the proposed development site revealed no archaeological features or artefacts.

The archaeological evaluation has been successful in fulfilling the primary aims and objectives of the Specification. A common stratigraphic sequence was recognised across the site comprised of topsoil/hardcore (100) sealing mid grey silty sand (101) which overlay the natural geology (102). Therefore, this evaluation has been successful in fulfilling the aims and objectives as set out in the planning condition and the Archaeological Specification.

13. Acknowledgements

SWAT Archaeology would like to thank the client for commissioning the project. Thanks are also extended to Mark Stevenson Archaeological Advisor (South London). Site survey and illustrations were produced by Peter Cichy. The fieldwork was undertaken by Peter and Bartek Cichy and the project was managed and report written by Dr Paul Wilkinson MCIfA.

Paul Wilkinson

16/03/2017

8

14. References

Institute for Field Archaeologists (IfA), Rev (2014). Standard and Guidance for archaeological field evaluation

SWAT Archaeology (2016) Specification for a Programme of Archaeological Investigation and Assessment of Land at the Cedar, 21 Bond Gardens, Wallington SM6 7LW

Historic England HER data 2016

OASIS ID: tba

PROJECT DETAILS	
Project Name	
	The Cedars, 21 Bond Gardens, Wallington SM6 7LW
Short Description of the	An archaeological evaluation comprising four evaluation
project	trenches was carried out at the above site, No archaeology
	was found.
Project Dates	22 nd November2015
	17 th February 2017
Previous/future work	No
Any associated project	BOND/EV/2016
reference codes	
Type of Project	Archaeological Evaluation
Site status	None
Current Land Use	Residential
Monument Type	n/a
Significant Finds	None
Investigation Type	Archaeological Evaluation
Prompt	Direction from Local Planning Authority

PROJECT LOCATION		
Country	England	
Site location	Wallington in London Borough of Sutton	
Postcode	SM6 7LW	
Study area	980 Square metres	
Site coordinates	NGR 529325 164939	
Height OD	Min: 34.50maOD Max 36.50maOD	•

PROJECT BIBLIOGRAPHY 1	
Publication type	Grey literature (unpublished document/manuscript)
Title	Archaeological Investigation of Land at The Cedars, 21 Bond
	Gardens, Wallingford SM6 7LW
Author (s)/Editor(s)	Wilkinson, P
Other bibliographic details	No
Date	16 th March 2017
Issuer or publisher	SWAT Archaeology
Place of issue or publication	Faversham, Kent
Description	Post Excavation Report
Entered by	Dr Paul Wilkinson (<u>info@swatarchaeology.co.uk</u>
Entered on	16 th March 2017

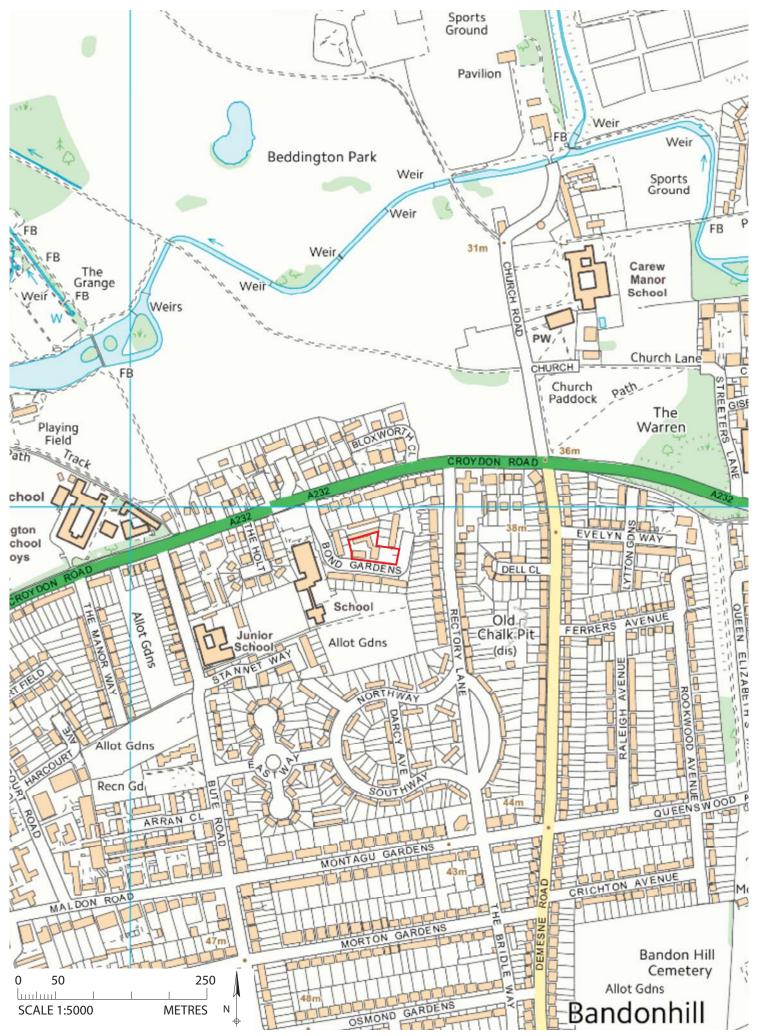


Figure 1: Site locatiopn map, scale 1:5000.



Figure 2: Site plan, scale 1:500



Figure 3: Site plan with foundation trench, scale 1:500

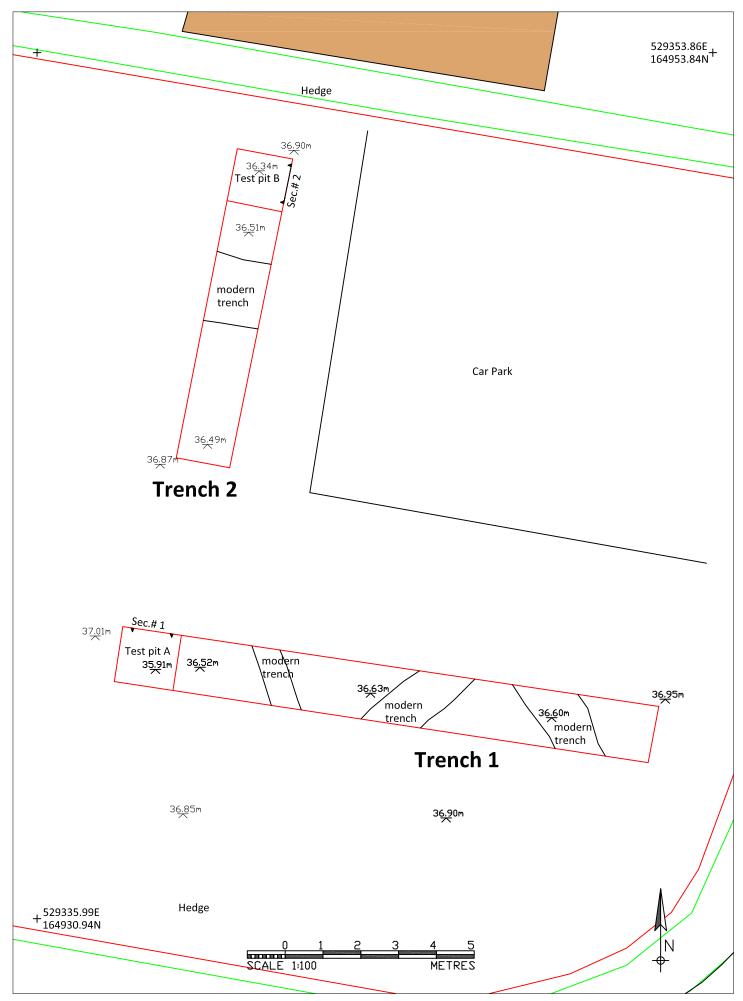


Figure 4: Plan of Trench 1 and 2, scale 1:100

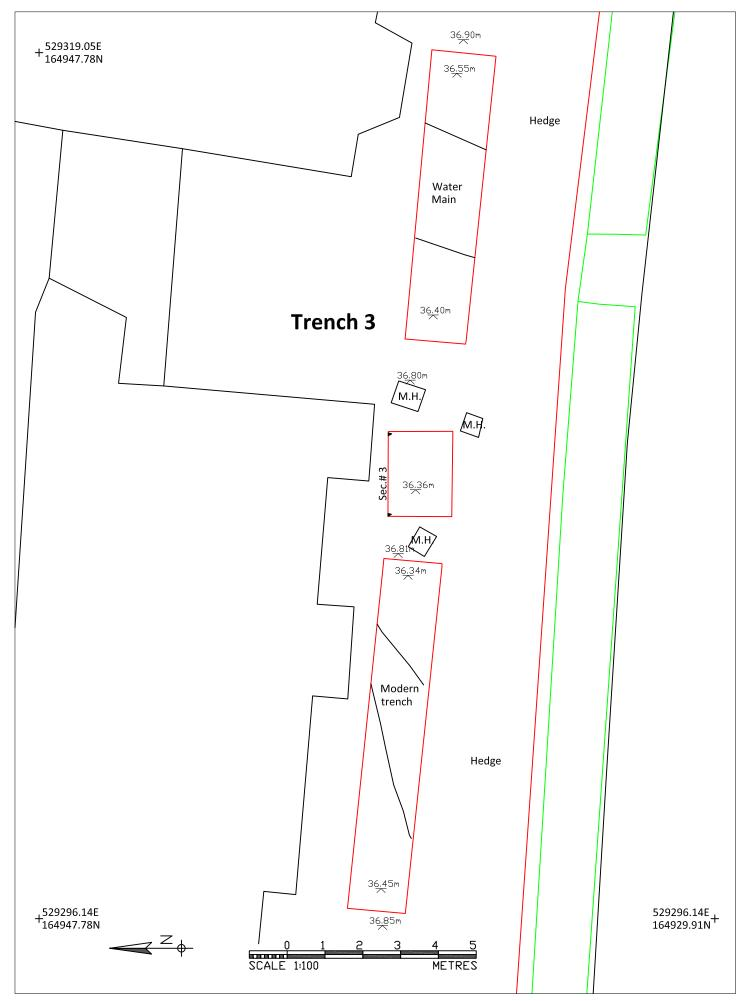


Figure 5: Plan of Trench 3, scale 1:100

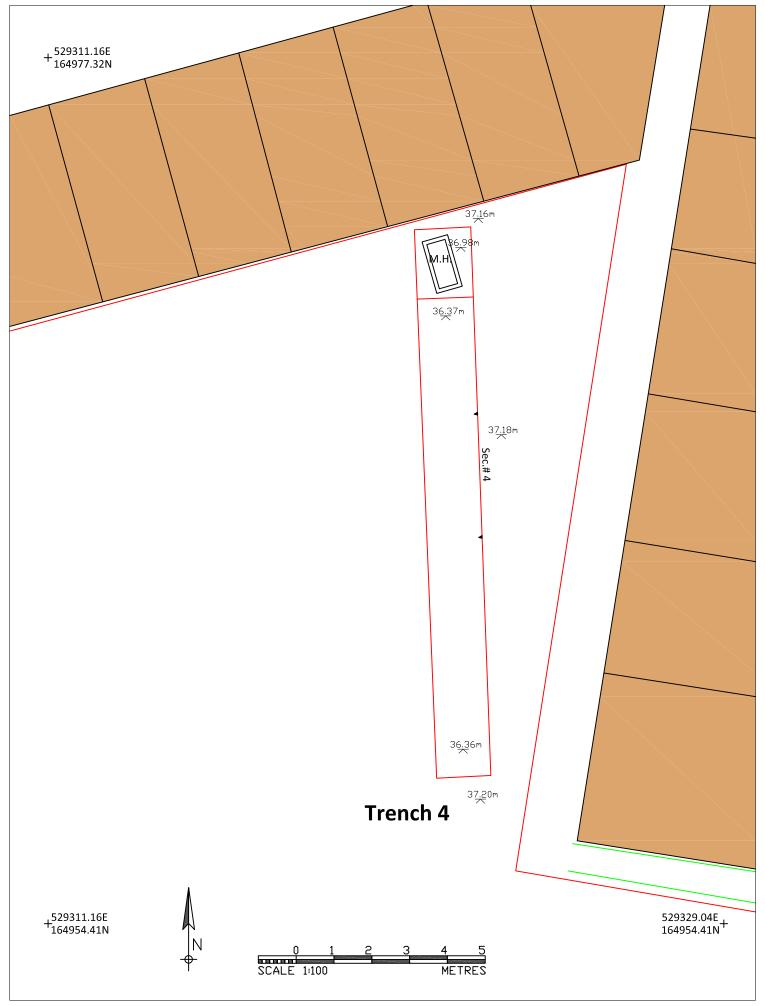


Figure 6: Plan of Trench 4, scale 1:100

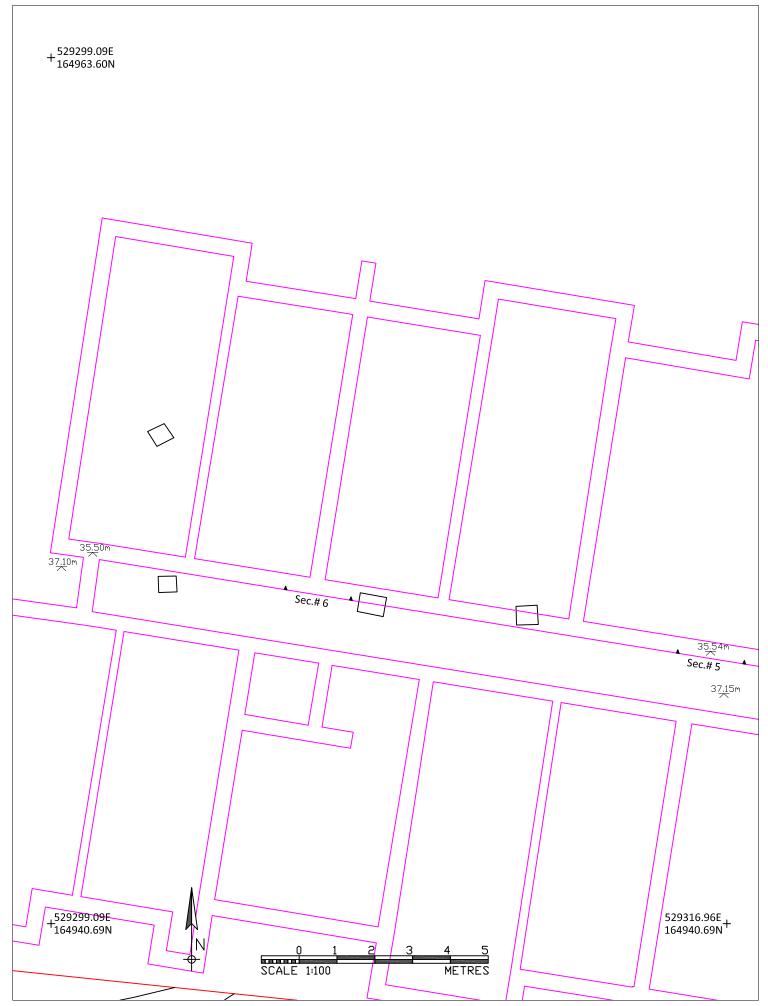


Figure 7: Plan of foundation trench, scale 1:100

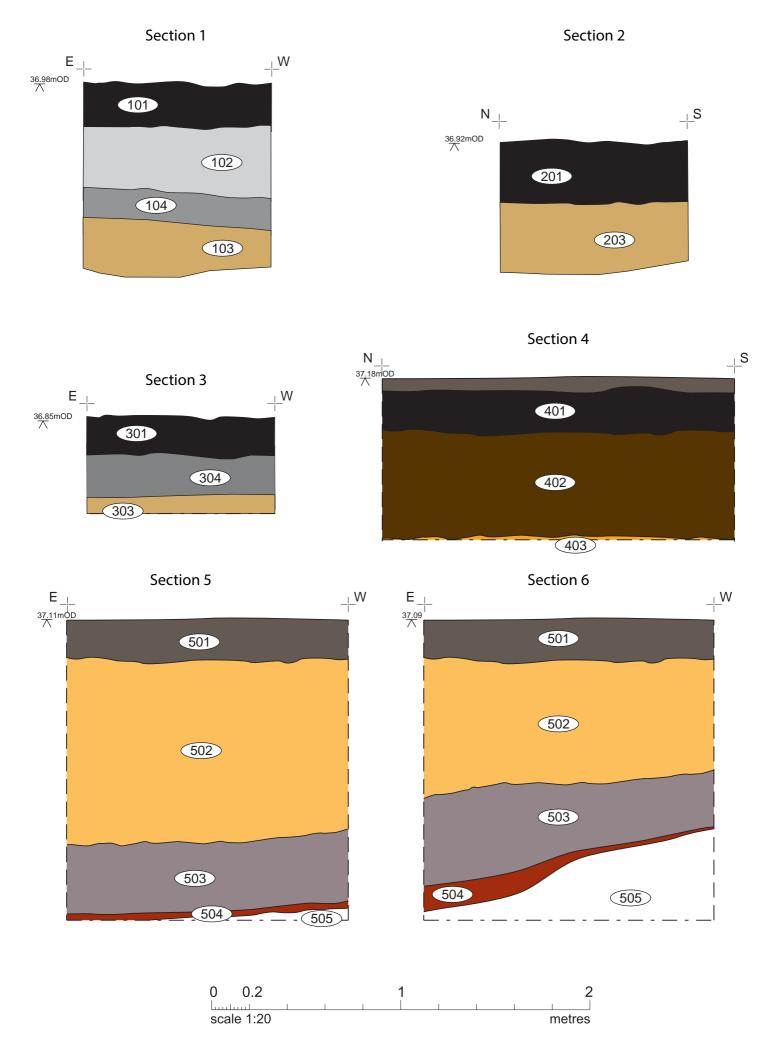


Figure 8: Representative sections.

Plates



Plate 1: Looking north-west, showing the site, Trench 1 in foreground, Trench 2 in background.



Plate 2: Looking south-east, showing site, Trench 1 visible in foreground, Trench 2 in background.



Plate 3: Showing Evaluation Trench 1. Looking west, one and half-metre scales.



Plate 4: Showing Evaluation Trench 1. Looking east, one and half-metre scales.



Plate 5: Showing representative section 1.1 in Trench 1 (trial test-pit in Trench 1). Looking north, one and half-metre scales.



Plate 6: Showing representative section 2.1 in Trench 2 (trial test-pit in Trench 2). Looking east, one and half-metre scales.



Plate 7: Showing evaluation Trench 2. Looking north, one and half-metre scales.



Plate 8: Showing evaluation Trench 3. Looking east, one and half-metre scales.



Plate 9: Showing eastern end of evaluation Trench 3, live water-main visible in foreground. Looking west, one and half-metre scales.



Plate 10: Showing representative section 3.1 in Trench 3. Looking north, one and half-metre scales.



Plate 11: Trench 4 and Plate 12 (below) Trench 4





Plate 13:Foundation trenches and Plate 14 (below) overall view of foundation trenches

